





EUROPEAN GNSS (GALILEO) INITIAL SERVICES

# OPEN SERVICE QUARTERLY PERFORMANCE REPORT

JANUARY - MARCH 2017

#### TABLE OF CONTENTS

1	INTRODUCTION	1
1.1	Galileo Constellation Status	2
2	EXECUTIVE SUMMARY	4
3	INITIAL OPEN SERVICE RANGING PERFORMANCE	7
3.1	Availability of the Galileo SF/DF Ranging Service	7
3.2	Per-slot Availability of HEALTHY Signal in Space	8
3.3	Galileo Signal in Space Ranging Accuracy	9
4	UTC DISSEMINATION AND GGTO DETERMINATION PERFORMANCE	12
4.1	Availability of the Galileo Time Correlation Parameters	12
4.2	Accuracy of the Galileo Time Correlation Parameters	14
5	GALILEO POSITIONING PERFORMANCE	16
5.1	Availability of Global Horizontal Dilution of precision (HDOP)	16
5.2	Availability of Galileo Horizontal Positioning	17
5.3	Galileo measured Positioning Performance	18
6	TIMELY PUBLICATION OF NOTICE ADVISORY TO GALILEO USERS (NAGUS)	22
7	REFERENCES	24
8	LIST OF ACRONYMS	25

#### LIST OF FIGURES

Figure 1: Monthly Availability of the Galileo SF/DF Ranging Service	7
Figure 2: "Per-Slot" availability of HEALTHY Signal in Space for the reporting period	8
Figure 3: Monthly Galileo SIS Ranging Accuracy (95 <sup>th</sup> percentile) "for any satellite", measured during reporting period for worst-case, Dual-Frequency (DF)	9
Figure 4: Monthly Galileo SIS Ranging Accuracy (95 <sup>th</sup> percentile) "for any satellite", measured during reporting period for worst-case, Single-Frequency (SF) 10	
Figure 5: Monthly Galileo SIS Ranging Accuracy (95 <sup>th</sup> percentile) "over all satellites" (constellation average), measured during the reporting period	11
Figure 6: Monthly availability of the UTC Determination Service during the reporting period	12
Figure 7: Monthly availability of the GGTO Determination during the reporting period	13
Figure 8: Long-term 95 <sup>th</sup> percentile of UTC Time Dissemination Accuracy and GGTO Determination Accuracy	14
Figure 9: Long-term 95 <sup>th</sup> percentile of UTC Frequency Dissemination Accuracy	15
Figure 10: Availability of HDOP ≤ 5	16
Figure 11: Availability of the Galileo Horizontal Positioning Service with Accuracy $\leq 10 \ [\text{m}]$	17
Figure 12: Horizontal Positioning Error (HPE) for "Galileo-only" users (January 2017)	18
Figure 13: Horizontal Positioning Error (HPE) for "Galileo-only" users (February 2017)	19
Figure 14: Horizontal Positioning Error (HPE) for "Galileo-only" users (March 2017)	19
Figures 15: Vertical Positioning Error (VPE) for Galileo only users (January 2017)	20
Figures 16: Vertical Positioning Error (VPE) for Galileo only users (February 2017)	20
Figures 17: Vertical Positioning Error (VPE) for Galileo only users (March 2017)	21

#### LIST OF TABLES

Table 1: Galileo Reported Constellation Information	2
Table 2: GSC Main Information web pages about Galileo Status (1/2)	2
Table 3: MPL Fulfilment Status Dashboard (1/2)	4
Table 4: MPL Fulfilment Status Dashboard (2/2)	5
Table 5: GSC Main Information web pages about Galileo Status (2/2)	22
Table 6: NAGUs published during Quarter	22

#### 1 INTRODUCTION

This document is the *Galileo Initial Open Service (IS OS) Public Performance Report* for the period of January, February and March 2017. Following the declaration of Initial Services in December 2016, a new edition will be published after each quarter, in order to provide the public with information about the Galileo Open Service measured performance statistics.

This document reports on the following performance parameters, with respect to their Minimum Performance Levels (MPLs) declared in the [OS-SDD]:

- ♦ Galileo Initial Open Service Ranging Performance;
- ♦ Galileo UTC Dissemination and GGTO Determination Performance;
- ♦ Galileo Positioning Performance;
- ♦ Timely Publication of Notice Advisory to Galileo Users (NAGUs)¹.

The document comprises the following sections:

Section 1: Introduces the Galileo Constellation Status over the quarterly reporting period. Some information about planned evolution of the Constellation is given in Section 2.

Section 2: Provides an executive summary about achieved performance. Details are reported in the following chapters.

Section 3: The Initial Open Service Ranging Performance is organized in two subsections: "Availability of the Galileo SF/DF Ranging Service" and "Galileo Signal in Space Ranging Accuracy". Furthermore, "Per-slot Availability of HEALTHY Signal in Space" is provided.

Section 4: The "UTC Dissemination and GGTO Determination Performance" is presented in two subsections: the "Availability of the Galileo Time Correlation Parameters" and the "Accuracy of the Galileo Time Correlation Parameters". Performance is evaluated for the Universal Time Coordinated (UTC) Time & Frequency Dissemination service and the GST-GPS Time Offset (GGTO) Determination.

Section 5: The "Galileo Positioning Performance" is illustrated in three subsections: "Availability of Global Horizontal Dilution of precision (HDOP)", "Availability of Galileo Horizontal Positioning" and "Galileo measured Positioning Performance".

Section 6: The "Timely Publication of Notice Advisory to Galileo Users (NAGUs)" is analysed.

Section 7: The cited reference documents are listed, along with a short abstract of the Minimum Performance Levels (MPLs) definitions as per [OS-SDD].

<sup>&</sup>lt;sup>1</sup> NAGUs are issued publicly by the European GNSS Service Centre (GSC)

#### 1.1 GALILEO CONSTELLATION STATUS

Table 1 provides the status of the Galileo constellation for which the performance data has been derived for the reporting period.

Satellite Code	SV ID (PRN)	CCSDS ID [hex]	Orbital Slot	Status
GSAT-0101	11	3A5	B05	Available
GSAT-0102	12	3A6	B06	Available
GSAT-0103	19	3A7	C04	Available
GSAT-0203	26	263	B08	Available
GSAT-0204	22	264	B03	Available
GSAT-0205	24	265	A08	Available
GSAT-0206	30	266	A05	Available
GSAT-0208	8	268	C07	Available
GSAT-0209	9	269	C02	Available
GSAT-0210	1	26A	A02	Available
GSAT-0211	2	26B	A06	Available

Table 1: Galileo Reported Constellation Information

For the most up-to-date information, please refer to the European GNSS Service Centre (GSC) Web pages:

GNSS Service Centre Web Resources				
Constellation Information	https://www.gsc-europa.eu/system-status/Constellation- Information			
Reference Constellation Orbital and Technical Parameters	https://www.gsc-europa.eu/system-status/orbital-and-technical-parameters			
Incident Reporting	https://www.gsc-europa.eu/helpdesk/galileo-incident-report-form (Galileo Incidents Report Form)			
Interactive support to users	https://www.gsc-europa.eu/contact-us/helpdesk (Galileo Help Desk)			

Table 2: GSC Main Information web pages about Galileo Status (1/2)

Note that the Galileo Help Desk allows close interaction with users, both to support the exploitation of Galileo services and to collect relevant information on signal performance as observed by the users.

Finally, an important service provided by the GSC consists of the timely publication of Notice Advisory to Galileo Users (NAGU) messages, as detailed in Section 6.

#### **2 EXECUTIVE SUMMARY**

During this first quarterly reporting period after declaration of Initial Services, the measured Galileo Initial Open Service performance figures in general exceed the Minimum Performance Level (MPL) targets specified in the [OS-SDD] with significant margins. The following dashboards summarize the compliance with MPLs, using the colour coding defined in the legend below:

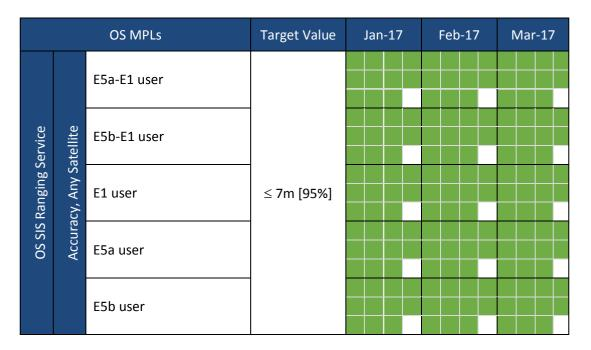


Table 3: MPL Fulfilment Status Dashboard (1/2)

#### Allocation of Satellites in previous table

GSAT-0101	GSAT-0102	GSAT-0103	GSAT-0210
GSAT-0203	GSAT-0204	GSAT-0205	GSAT-0211
GSAT-0206	GSAT-0208	GSAT-0209	-

# MPL measurement not available (e.g.: satellite not yet declared available) Target Value for MPL is fulfilled Target Value for MPL is NOT fulfilled (less than 10% away from the Target Value) Target Value for MPL is NOT fulfilled (more than 10% away from the Target Value)

		OS I	MPLs	Target Value	Jan-17	Feb-17	Mar-17
	1	E5a-E1 user					
	Accuracy, Over All Satellites	E5b-E1 user					
		E1 user		≤ 2m [95%]			
	ccura Sa	E5a user					
ηg	А	E5b user					
SIS Ranging			E5a-E1				
SIS			E5b-E1				
	oility	Per-slot	E1	≥ 87%			
	Availability		E5a				
			E5b				
		Ranging Service	SF / DF Worst Case @ WUL	≥ 87%			
	Accuracy	UTC Time Diss	emination	≤ 30ns [95%]			
		UTC Frequency Dissemination		< 3E-13 [95%]			
ing		GGTO Determ	ination	≤ 20ns [95%]			
Timing	bility	UTC Determin	ation Service	≥ 87%			
	Availability	GGTO Determination Service		≥ 80%			
ırface	NAGU	Planned Timel	iness	≥ 1 day	N/A		
User Interfac		NAGI	Unplanned Tir	neliness	≤ 3 days		

Table 4: MPL Fulfilment Status Dashboard (2/2)

Availability of the Galileo Ranging Service at the Worst User Location (WUL), with monthly values of 100%, is significantly above expectations, where the MPL is 87%. The "per-satellite" Availability of a Healthy Signal, with average monthly values better than 97.33%, is also significantly better than the MPL of 87%.

The **Signal in Space Ranging Accuracy** shows a 95<sup>th</sup> percentile monthly accuracy better than **1.07** [m] for individual space vehicles. Compliance with the [OS-SDD] MPL is also achieved in this case, with the threshold fixed to **7** [m].

The average over all space vehicles provides figures better than **0.7** [m], which is comfortably within the specified [OS-SDD] MPL threshold of **2** [m].

**Availability of the Galileo UTC Time Determination Service** is achieved, with a monthly value of **100%**, compared to the [OS-SDD] MPL target of **87%**.

**Availability of GGTO Determination** (not declared as a Service in this phase) was **100**% in January and March, showed a slightly lower figure of **96.44**% in February. This was still well above the [OS-SDD] MPL target of **80**%.

Excellent values are achieved for UTC Time Dissemination Service Accuracy ( $\leq$  11.70 [ns]), UTC Frequency Dissemination Service Accuracy (normalized offset better than  $4.55 \times 10^{-14}$ ) and the GGTO Determination Accuracy ( $\leq$  7.3 [ns]), all computed by accumulating samples over the previous 12 months  $^2$ . The [OS-SDD] MPL targets are all met, respectively 30 [ns],  $3 \times 10^{-13}$  and 20 [ns].

The **Availability of HDOP**  $\leq$  **5** is at least **67.71%**, while the Availability of **Galileo Horizontal Positioning** is at least **78.97%**. These figures are in line with the deployment status of the Galileo constellation during the reporting period (11 declared operational satellites) and with the expected minimum threshold for Initial Services, defined in the [OS-SDD] as **50%** in both cases. These figures will continuously improve with the constellation completion towards the final operational capability.

Availability figures are complemented with "Galileo-only" measured 3D positioning performance attainable when PDOP ≤ 6, notwithstanding the fact that positioning is not yet declared as a Galileo Service. The 95<sup>th</sup> percentile of **Horizontal and Vertical Positioning Errors** (HPE and VPE, correspondingly) does not exceed **3.56** [m] and **4.12** [m] respectively during the reporting period. **Horizontal and Vertical 3D Positioning Errors** are within **2.85** [m] and **4.87** [m] respectively for HPE and VPE during the same observation interval. In line with the [OS-SDD], no MPL is presently applicable to HPE and VPE values.

Regarding **Publication of NAGUs**, [OS-SDD] MPLs are met for both Planned and Unplanned events, so that the target of at least **24 hours** before a scheduled event starts is always achieved, as well as not more than **72 hours** after an unscheduled one.

Further performance improvements are expected with the on-going Galileo System deployment.

A successful simultaneous launch of four Galileo satellites (GSAT-0207, -0212, -0213, -0214) occurred on November 17<sup>th</sup>, 2016; these satellites are currently in the commissioning phase.

<sup>&</sup>lt;sup>2</sup> Monthly figures related to time scales result from processing measurements accumulated since an initial time that is prior to the declaration of Galileo Initial Services.

#### 3 INITIAL OPEN SERVICE RANGING PERFORMANCE

In this section of the report the following performance figures for the Galileo Initial Open Service are provided:

- ♦ Availability of the Galileo SF/DF Ranging Service in section 3.1.
- Per-slot Availability of HEALTHY Signal in Space in section 3.2.
- ♦ Galileo Signal in Space Ranging Accuracy in section 3.3.

#### 3.1 AVAILABILITY OF THE GALILEO SF/DF RANGING SERVICE

The Availability of the Galileo SF/DF Ranging Service is computed at any user location as the percentage of time that the user is provided with at least one HEALTHY<sup>3</sup> Galileo Open Service (OS) Signal in Space (SiS).

The following figure shows the monthly availabilities of the Galileo Single Frequency (SF) and Dual Frequency (DF) Ranging Services at the Worst User Location (WUL). WUL is selected among the nodes of an equally spaced geographic grid, within the Navigation Service coverage area.

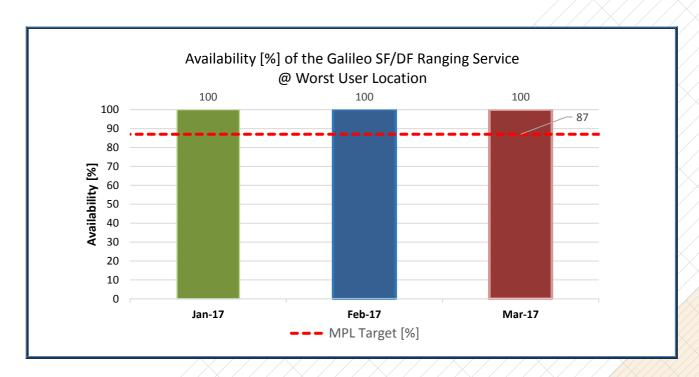


Figure 1: Monthly Availability of the Galileo SF/DF Ranging Service

-

<sup>&</sup>lt;sup>3</sup> **HEALTHY** Galileo Open Signal in Space is defined in [OS-SDD].

The availability of the Galileo Dual Frequency and Single Frequency Ranging Service is always **100%** for the reported months, well above the Minimum Performance Level from [OS-SDD], specified as **87%** <sup>4</sup>.

#### 3.2 PER-SLOT AVAILABILITY OF HEALTHY SIGNAL IN SPACE

The "Availability of HEALTHY Signal in Space" is defined, for each Galileo constellation operational satellite, as the percentage of time that the specific satellite broadcasts HEALTHY<sup>3</sup> Galileo Open Service Signals in Space. Figure 2 provides the Signal in Space "per slot", constellation averaged monthly availability of Galileo HEALTHY Signals in Space over the reporting period.<sup>5</sup> The worst-case among Single Frequency/Dual Frequency RF signals and signal combinations is considered, per each space vehicle, and for each month. The [OS-SDD] Minimum Performance Level (MPL) specifies 87% <sup>6</sup> as target for the annually normalised constellation average. A moving average is implemented starting from January 2017; the monthly constellation behaviour is in line with the required annual figure.

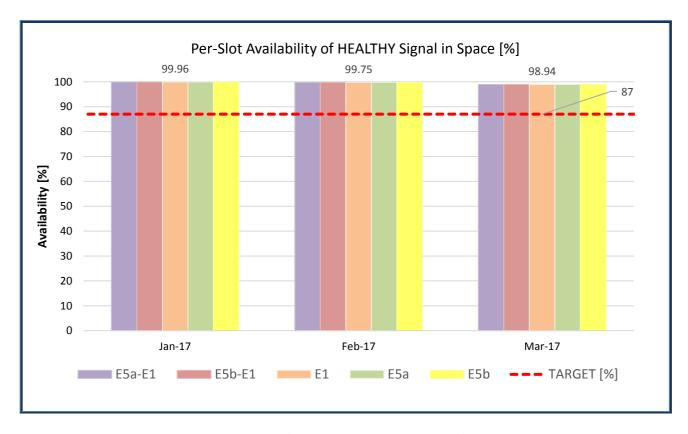


Figure 2: "Per-Slot" availability of HEALTHY Signal in Space for the reporting period

<sup>&</sup>lt;sup>4</sup> Ref.: [OS-SDD], §3.5.2 (Table 15) and §3.5.3 (Table 16)

<sup>&</sup>lt;sup>5</sup> The [OS-SDD] foresees an "annual normalisation", which is actually implemented with an incremental averaging process, accumulating data after the declaration of Initial Services in December 2016

<sup>&</sup>lt;sup>6</sup> Ref.: [OS-SDD], §3.5.1 (Table 14)

#### 3.3 GALILEO SIGNAL IN SPACE RANGING ACCURACY

The Galileo Signal In Space Error (SISE) vector provides the instantaneous difference between the Galileo satellite position/clock offset as obtained from the broadcast Navigation message, and the "true" satellite position/clock offset. The true orbit path and clock performance are precisely reconstructed using sophisticated tools. When projecting SISE to the user location, the obtained scalar value is also named Ranging Accuracy and represents the ranging error affecting a user receiver. The following figures show the 95<sup>th</sup> percentile of the monthly global average of the instantaneous Ranging Accuracy, achieved for each Galileo operational satellite and Single Frequency/Dual Frequency combinations. Projection of SISE is implemented at the nodes of a virtual grid, representing all user locations within the Navigation Service coverage area. Any signals carrying Navigation message information with Ageing of Time of Ephemeris beyond the validity period of 4 hours are filtered out, as per [OS-SDD] and explained in §5.3.

As shown in the following figures, the Galileo Signal in Space Ranging Accuracy "for any space vehicle" is below **1.07** [m] over all satellites and frequency combinations. Compliance with [OSSDD] MPL is achieved, where a maximum threshold of **7** [m] <sup>7</sup> is specified for the individual satellite monthly performance.

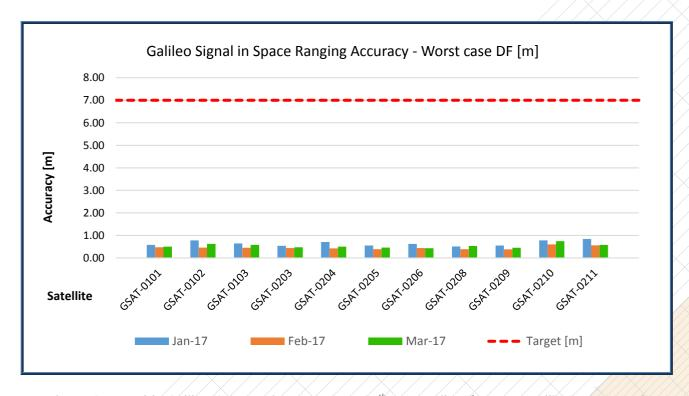


Figure 3: Monthly Galileo SIS Ranging Accuracy (95<sup>th</sup> percentile) "for any satellite", measured during reporting period for worst-case, Dual-Frequency (DF)

-

<sup>&</sup>lt;sup>7</sup> Ref.: [OS-SDD] , §3.4.1 (Table 9)

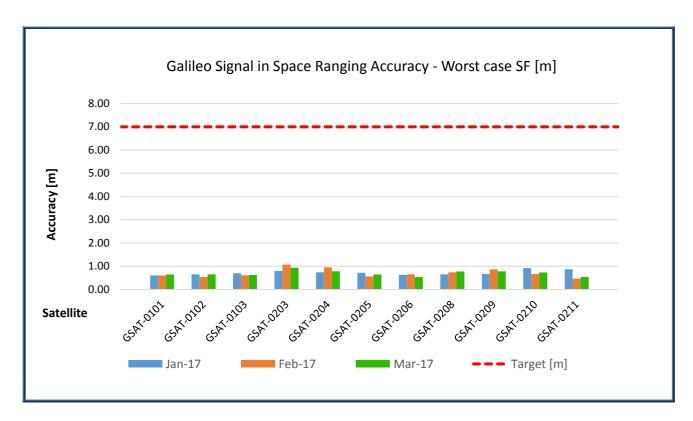


Figure 4: Monthly Galileo SIS Ranging Accuracy (95<sup>th</sup> percentile) "for any satellite", measured during reporting period for worst-case, Single-Frequency (SF)

As shown in the following figure, the average "over all satellites" provides figures better than **0.7 [m]** for all possible Single Frequency and Dual Frequency combinations. Compliance with [OSSDD] MPL is therefore achieved, where a maximum threshold of **2 [m]** <sup>8</sup> is specified for the constellation mean.

<sup>&</sup>lt;sup>8</sup> Ref.: [OS-SDD] , §3.4.1 (Table 10)

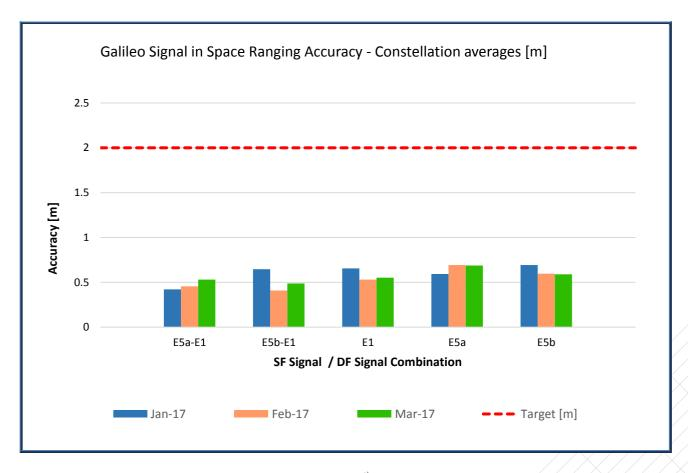


Figure 5: Monthly Galileo SIS Ranging Accuracy (95<sup>th</sup> percentile) "over all satellites" (constellation average), measured during the reporting period

## 4 UTC DISSEMINATION AND GGTO DETERMINATION PERFORMANCE

In this section of the report the following performance figures are provided:

- ♦ Availability of the Galileo Time Correlation Parameters in section 4.1.
- ♦ Accuracy of the Galileo Time Correlation Parameters in section 4.2.

### 4.1 AVAILABILITY OF THE GALILEO TIME CORRELATION PARAMETERS

The Availability of the Galileo Universal Time Coordinated (UTC) Time Determination Service is defined as the percentage of time that the system provides at least one HEALTHY<sup>3</sup> ranging/timing Signal in Space above a minimum elevation angle of 5 degrees. The following figure provides the Worst User Location Availability of the UTC Determination service, computed for a virtual grid of user locations over the service coverage area.

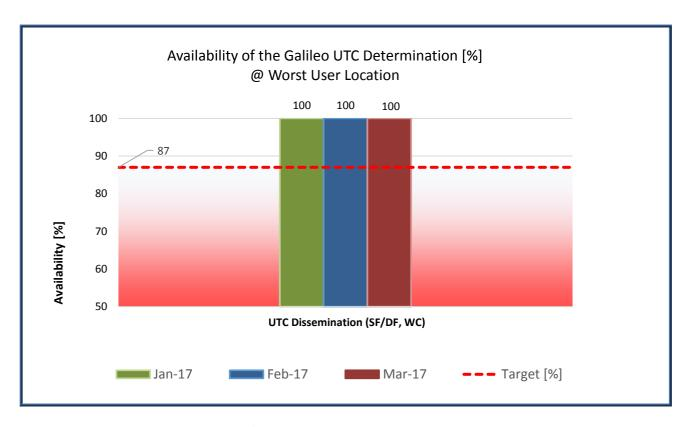


Figure 6: Monthly availability of the UTC Determination Service during the reporting period

The *Availability of Galileo to GPS Time Offset (GGTO) Determination* is the percentage of time that the system provides at least one non-dummy GGTO<sup>9</sup> set of coefficients within the Navigation message, acquiring SiS from a space vehicle seen above a minimum elevation angle of 5 degrees. The following figure provides the worst user location availability of the GGTO Determination computed for a virtual grid of user locations over the service coverage area.

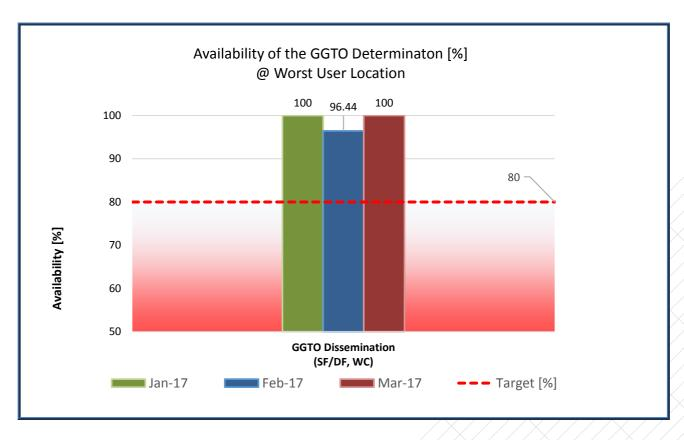


Figure 7: Monthly availability of the GGTO Determination during the reporting period

The monthly availability of the Galileo UTC Determination Service always reaches **100%** over the reporting period. The Galileo user GGTO Determination capability is **100%** in January and March, while it is **96.44%** in February; the reason for the drop in availability was the dissemination of "dummy" GST-GPS Time correlation coefficients, due to known issues affecting the system under deployment that are planned to be resolved in the short term.

However, the MPL of 87% <sup>10</sup> specified by [OS-SDD] is fully achieved in both cases.

<sup>&</sup>lt;sup>9</sup> "Dummy" GGTO is defined in [OS-SDD] and in Galileo SiS ICD in terms of "all 1's" appearing in the GGTO parameters binary slot(s) carried by the Navigation message.

<sup>&</sup>lt;sup>10</sup> Ref.: [OS-SDD] , §3.5.4 (Table 17) and §3.6.1.2 (Table 19)

### 4.2 ACCURACY OF THE GALILEO TIME CORRELATION PARAMETERS

The Galileo Signal in Space *Universal Time Coordinated (UTC) Time Dissemination Accuracy* and the Galileo Signal in Space *Universal Time Coordinated (UTC) Frequency Dissemination Accuracy* are computed as the daily average error of the normalized time and frequency offset relative to UTC for a user equipped with a Standard Timing / Calibration Laboratory Receiver. <sup>11</sup>

The *Galileo to GPS Time Offset (GGTO) Determination Accuracy* is computed as the daily average of the difference between the GST-GPS Time Offset computed using the Galileo navigation message and the true GST-GPS Time Offset.

Figure 8 shows the 95<sup>th</sup> percentile of the daily average of the UTC Dissemination Accuracy and the GGTO Determination Accuracy, while Figure 9 shows the 95<sup>th</sup> percentile of the UTC Frequency Dissemination Accuracy, computed accumulating measurement data over the past 12 months <sup>12</sup>.

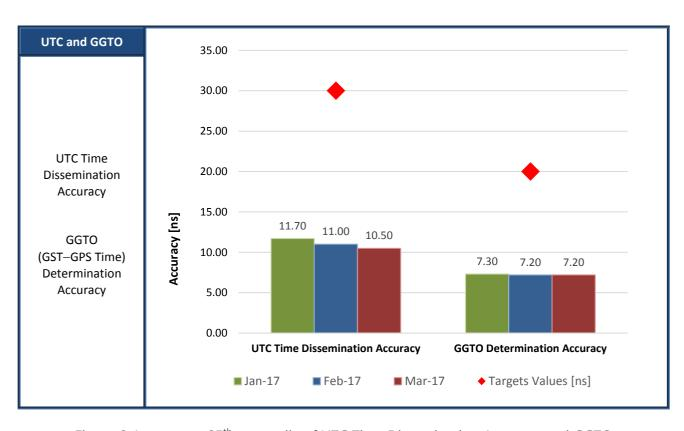


Figure 8: Long-term 95<sup>th</sup> percentile of UTC Time Dissemination Accuracy and GGTO Determination Accuracy

<sup>&</sup>lt;sup>11</sup> Note that the final UTC Determination Accuracy experienced by the user will be also affected by ranging errors, on top of the reported UTC Dissemination Accuracy

<sup>&</sup>lt;sup>12</sup> Monthly figures result from a processing that includes measurements accumulated since an initial time which is antecedent to the declaration of Galileo Initial Services

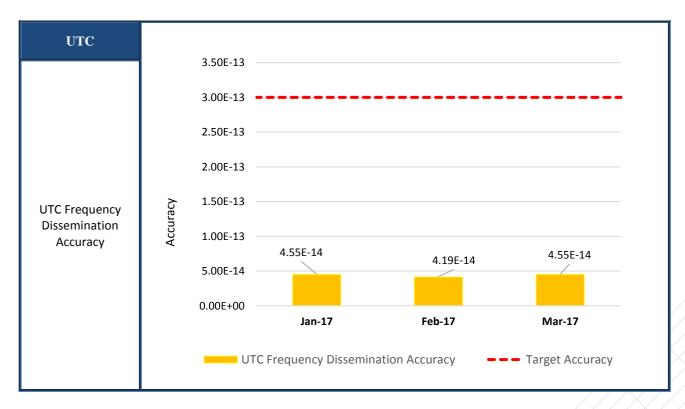


Figure 9: Long-term 95<sup>th</sup> percentile of UTC Frequency Dissemination Accuracy

As seen in Figure 8, the long term 95<sup>th</sup> percentile of UTC Dissemination Accuracy is always better than **11.7** [ns] and the GGTO Determination Accuracy of **7.3** [ns], which are both well within the [OS-SDD] Minimum Performance Level specifications of **30** [ns] and **20** [ns], respectively <sup>13</sup>.

Regarding UTC Frequency Dissemination accuracy, Figure 9 shows that the maximum measured 95<sup>th</sup> percentile value of **4.55E–14** is well within the [OS-SDD] MPL normalised annual ceiling of **3.0E–13** <sup>14</sup>.

<sup>&</sup>lt;sup>13</sup> Ref.: [OS-SDD], §3.4.3 (Table 12) and §3.6.1.2 (Table 18)

<sup>&</sup>lt;sup>14</sup> Ref.: [OS-SDD] , §3.4.4 (Table 13)

#### 5 GALILEO POSITIONING PERFORMANCE

In this section of the report the following performance figures are provided:

- ♦ Availability of Global Horizontal Dilution of precision (HDOP) in section 5.1
- Availability of Galileo Horizontal Positioning in section 5.2
- ♦ Galileo measured Positioning Performance in section 5.3

No specific MPLs are defined in this case, but the target expectation is an availability of at least 50% <sup>15</sup>.

### 5.1 AVAILABILITY OF GLOBAL HORIZONTAL DILUTION OF PRECISION (HDOP)

The *Availability of Global* Horizontal Dilution of precision (HDOP) is defined as the percentage of time that at least 3 Galileo satellites transmitting HEALTHY Galileo Open Service Signal in Space, above a minimum elevation angle of 5 degrees and satisfying a condition of HDOP below 5, are in view from the user location.

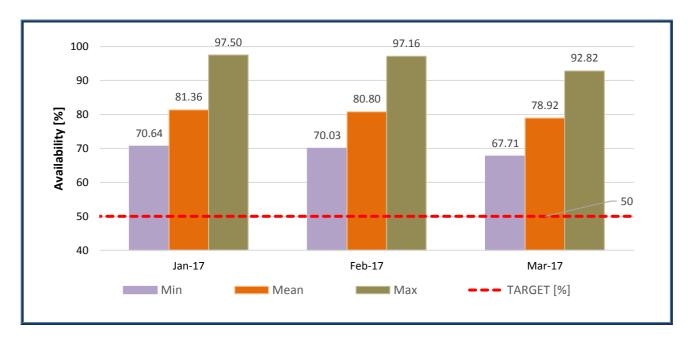


Figure 10: Availability of HDOP  $\leq 5$ 

-

<sup>&</sup>lt;sup>15</sup> Ref.: [OS-SDD] , §C.7.1 (Table 25) and §C.7.2 (Table 26)

Figure 10 above the monthly HDOP average availability computed for a grid of user locations within the service coverage area.

#### 5.2 AVAILABILITY OF GALILEO HORIZONTAL POSITIONING

The Availability of Galileo Horizontal Positioning is defined as the percentage of time with a horizontal positioning error less than or equal to 10 [m], considering only HEALTHY<sup>3</sup> Galileo Open Signal in Space from satellites above a minimum elevation angle of 5 degrees and assuming a receiver operating in "altitude hold" mode, with HDOP filtering. Note that Horizontal Positioning assumes that Navigation Equations are to be solved in 2 dimensions <sup>16</sup>.

Figure 11 shows the monthly average availability computed for a grid of user locations within the service coverage area, considering only system level contributions to the positioning error.

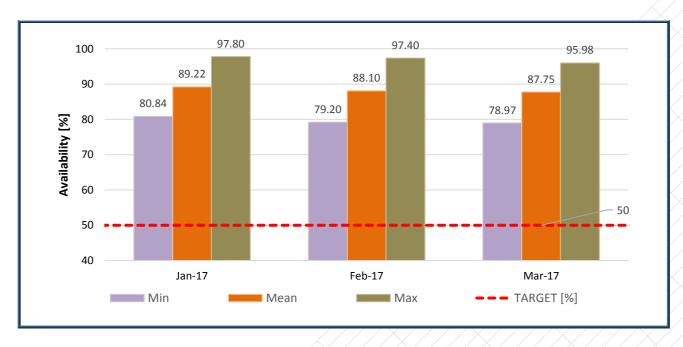


Figure 11: Availability of the Galileo Horizontal Positioning Service with Accuracy ≤ 10 [m]

<sup>&</sup>lt;sup>16</sup> E.g.: determining only user latitude and longitude, while the altitude over Earth ellipsoid is provided as input known *a priori* 

#### 5.3 GALILEO MEASURED POSITIONING PERFORMANCE

Although the Galileo FOC constellation is not yet complete and positioning is not declared as a Galileo Service, this section provides Navigation Sensor Error estimates as an indication of Galileo Navigation Positioning performance capabilities.

The following figures show the *Horizontal and Vertical Positioning Accuracy Performance* based on measurements collected over a number of test receivers, solving for user coordinates by following OS-SDD recommendations about SIS health status, "Ageing of toE" <sup>17</sup> and PDOP  $\leq$  6. To this aim it is recalled that, according to the [OS-SDD] directions, Navigation message coefficients with an Ageing of toE beyond 4 hours have expired validity, so that ranging observables from a corresponding satellite and signal should not be used for positioning and/or time measurement purposes. The horizontal axis is limited on each plot to a maximum error of 20 metres. Each figure reports also the number of samples exceeding a horizontal or vertical error larger than 20 [m].

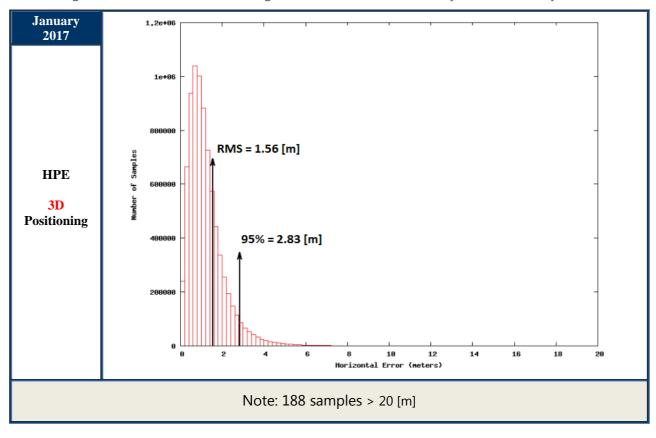


Figure 12: Horizontal Positioning Error (HPE) for "Galileo-only" users (January 2017)

<sup>&</sup>lt;sup>17</sup> Parameter "toE" (Time of Ephemeris) is disseminated in the Navigation message, as part of the Ephemeris Set. See [SIS-ICD], section 5.1.1

February 2017

900000

RMS = 1.58 [m]

95% = 2.85 [m]

900000

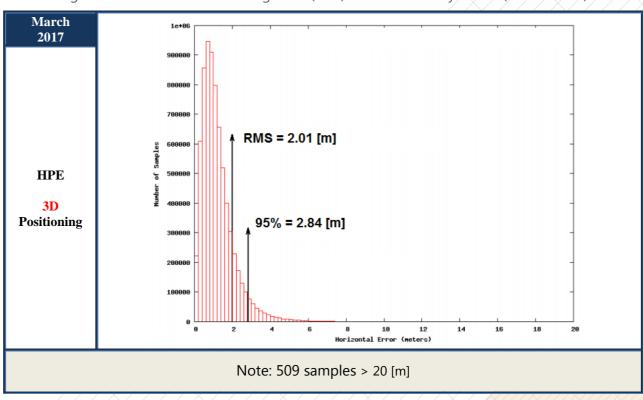
1000000

1000000

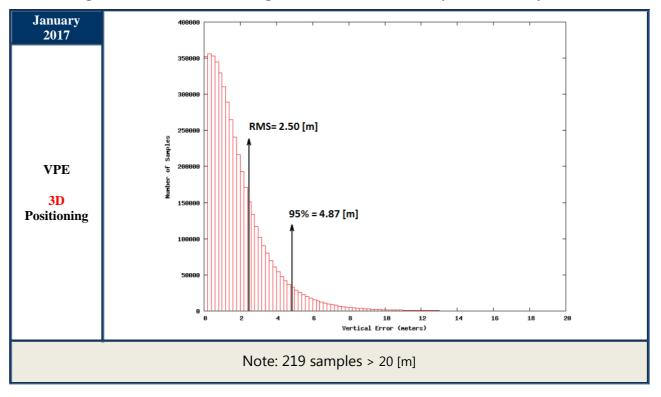
Note: 731 samples > 20 [m]

Figure 13: Horizontal Positioning Error (HPE) for "Galileo-only" users (February 2017)

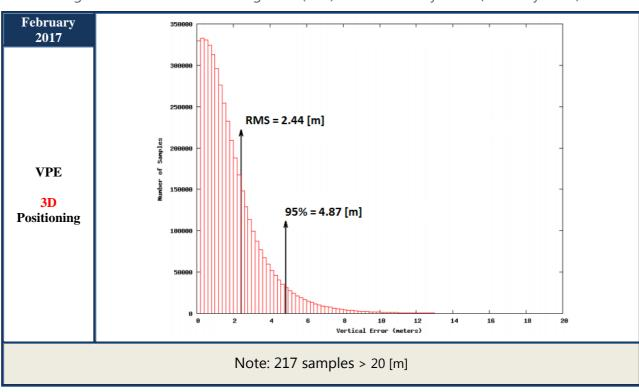


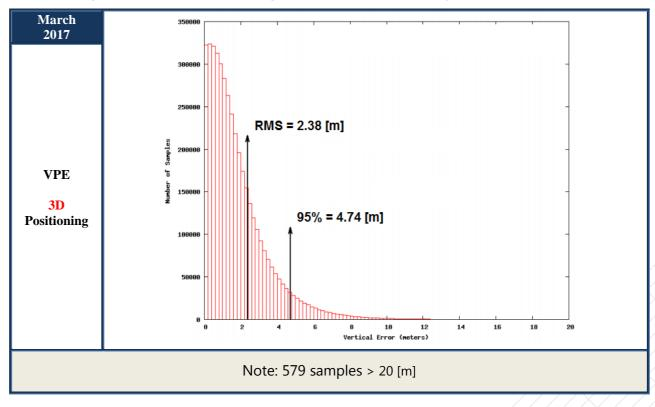


Figures 15: Vertical Positioning Error (VPE) for Galileo only users (January 2017)



Figures 16: Vertical Positioning Error (VPE) for Galileo only users (February 2017)





Figures 17: Vertical Positioning Error (VPE) for Galileo only users (March 2017)

# 6 TIMELY PUBLICATION OF NOTICE ADVISORY TO GALILEO USERS (NAGUS)

The European GNSS Service Centre (GSC) is responsible for the timely publishing of Notice Advisory to Galileo Users (NAGU) messages on its web pages:

	GNSS Service Centre NAGU Publication Service Web Pages
NAGUs	https://www.gsc-europa.eu/system-status/user-notifications  (Active user Notifications)
Information	https://www.gsc-europa.eu/system-status/user-notifications-archive  (Archived user Notifications)

Table 5: GSC Main Information web pages about Galileo Status (2/2)

During the reporting period, the following NAGUs have been published:

Month	Notice Advisory [ ID ]	Туре
January	"USABLE" – Space vehicle GSAT-0205 (E24) [ <u>2017001</u> ]	U
February	"GENERAL" – Short term GGTO Outage [ 2017002 ]	U
	"PLN_OUTAGE" – GSAT-0203 (E26) [ <u>2017003</u> ]	Р
	"PLN_OUTAGE" – GSAT-0206 (E30) [ <u>2017004</u> ]	Р
March	"USABLE" – Space vehicle GSAT-0203 (E26) [ <u>2017005</u> ]	U
	"UNP_UNUFN " – Space vehicle GSAT-0205 (E24) [ <u>2017006</u> ]	U
	"USABLE" – Space vehicle GSAT-0205 (E24) [ <u>2017007</u> ]	U
	"USABLE" – Space vehicle GSAT-0206 (E30) [ 2017008 ]	U
	"PLN_OUTAGE" – GSAT-0208 (E08) [ <u>2017009</u> ]	Р
	"PLN_OUTAGE" – GSAT-0209 (E09) [ <u>2017010</u> ]	Р
	"USABLE" – Space vehicle GSAT-0208 (E08) [ <u>2017011</u> ]	U
	"USABLE" – Space vehicle GSAT-0209 (E09) [ 2017012 ]	U
	NAGU Type Categorization: "P" = Planned, "U" = Unplanned	

Table 6: NAGUs published during Quarter

According to MPLs in the [OS-SDD], NAGUs related to Planned events need to be published at least **24** hours <sup>18</sup> before the event starts. During the reporting period, the target MPL for Planned NAGUs has been achieved in all cases, with an average of more than **135** hours and a worst case of 61 hours before occurrence of the event.

For Unplanned events, the [OS-SDD] allows a delay of up to **72** hours <sup>18</sup> from the detection of the unplanned event until a corresponding NAGU is issued.

The target MPL for Unplanned NAGUs is achieved in all cases, with an average less than **37** hours and a worst case of 61 hours after detection of the unplanned event.

<sup>&</sup>lt;sup>18</sup> Ref.: [OS-SDD] , §3.7.1 (Table 20)

#### 7 REFERENCES

This section identifies the documents explicitly referenced in this Galileo Initial Open Service Public Performance Report.

[SIS-ICD]	European GNSS (Galileo) Open Service Signal-In-Space Interface Control
	Document (OS-SIS-ICD), Issue 1.3, European Union, December 2016
[IONO]	Ionospheric Correction Algorithm for Galileo Single Frequency Users, Issue 1.2, European Union, September 2016
IOC CDDI	Furgues CNSS (Calilea) Open Service Definition Desument (OS SDD) Issue 1.0

[OS-SDD] European GNSS (Galileo) Open Service Definition Document (OS-SDD), Issue 1.0, European Union, December 2016.

Previous documents are made available to users through the web portal of the European GNSS Service Centre (<a href="http://www.gsc-europa.eu/">http://www.gsc-europa.eu/</a>).

For an exhaustive description about Minimum Performance Levels (MPLs), the reader is referred to the [OS-SDD]: individual sections of the Service Definition Document have been addressed throughout this report when referring to MPL target values.

#### 8 LIST OF ACRONYMS

Acronym	n Definition		
AOD	Age Of Data – Elapsed time, since a data set was generated by GMS		
DF	(Galileo OS) Dual Frequency combination (E5a-E1, E5b-E1)		
DOP	Dilution of Precision		
DVS	Data Validity Status L-band flag		
FOC	Full Operational Capability		
GGTO	GST-GPS Time Offset		
GESS	Galileo Experimental Sensor Stations		
GPS	Global Positioning System		
GSC	European GNSS Service Centre		
GST	Galileo System Time		
HDOP	Horizontal Dilution of Precision		
НРЕ	Horizontal Positioning Error		
ICD	Interface Control Document		
IOV	In-Orbit Validation		
IS	(Galileo) Initial Services		
MPL	Minimum Performance Level		
NAGU	Notice Advisory to Galileo Users		
NAPA	No Accuracy Prediction Available		
NDV	Navigation Data Valid		
000	Out Of Service		
OS	(Galileo Navigation) Open Service		
	/b/://./.b////./././././././././././././		
PDOP	Position Dilution of Precision		
RMS	Root Mean Square		

Acronym	Definition	
SDD	Service Definition Document	
SF	(Galileo OS) Single Frequency (E1, E5a, E5b)	
SHS	Signal Health Status L-band flag	
SIS	Signal in Space	
SISE	Signal In Space Error vector (4-dimensional)	
SISA	Signal in Space Accuracy L-band flag	
UTC	Universal Time Coordinated	
VPE	Vertical Positioning Error	
WUL	Worst User Location	

**End of Document** 



